



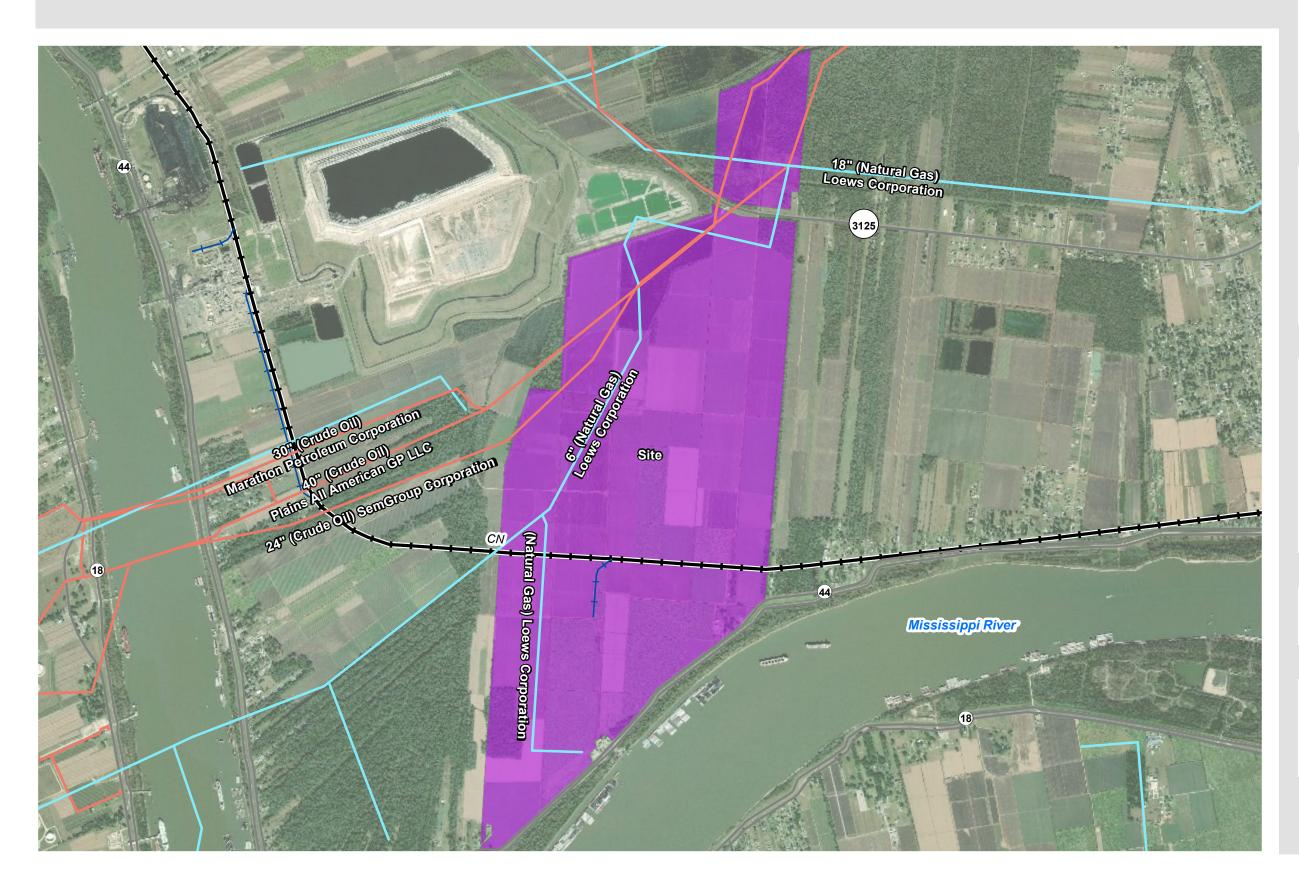
PIPELINE INFRASTRUCTURE

Welham Site

446 North Blvd Baton Rouge, LA 70802

Phone: 1-800-542-2668 laed@entergy.com

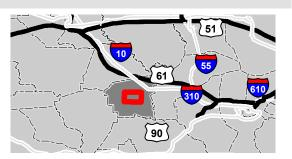
GoEntergy.com/Louisiana



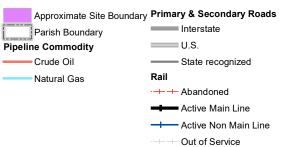
ST. JAMES PARISH



VIEW EXTENT



LEGEND



NOTE

These drawings are provided merely to assist in economic development efforts. The Entergy Companies make no representations or warranties whatsoever regarding the accuracy or completeness of any information contained herein nor the condition or suitability of any properties. Users should direct inquiries about any property to the listing broker for that property.

SOURCE

Service Layer Credits: Source: Esri, DigitalGlobe, GeoEye, Earthstar Geographics, CNES/Airbus DS, USDA, USGS, AeroGRID, IGN, and the GIS User Community. Site boundary is approximated via Louisiana Site Selection Center. Rail data from USDOT. Roads data from LADOTD. Pipeline data from PennWell MAP Search (2018).

		Create Date: 7	d by: AAS /10/2019	N
0	0.25	0.5	1 Miles	
0	375	750	1,500 Meters	