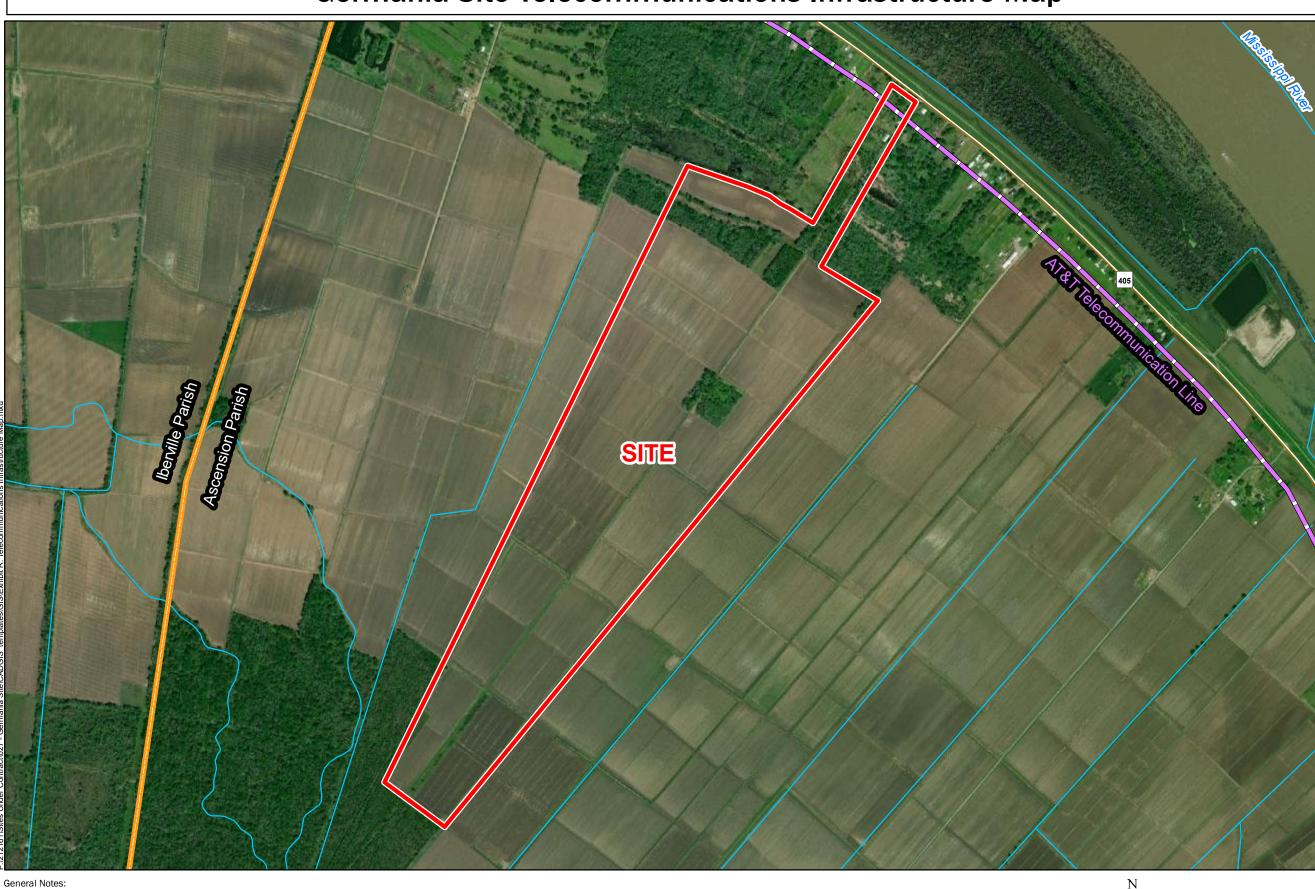


Exhibit R. Germania Site Telecommunications Infrastructure Map







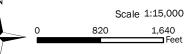
Germania Site Telecommunications Infrastructure Map

General Notes:

1. No attempt has been made by CSRS, Inc. to verify site boundary, title, actual legal ownership, deed restrictions, servitudes, easements, or other burdens on the property, other than that furnished by the client or his representative. 2. Transportation data from 2013 TIGER datasets via U.S. Census Bureau at ftp://ftp2.census.gov/geo/tiger/TIGER2013.

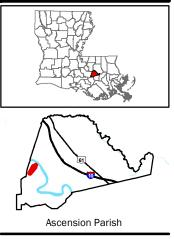
3. Utility information from visual inspection and/or the individual utility operators. Exact field location has not been determined by survey. The lines shown are an approximate representation only and may have been offset for depiction purposes. 4. 2015 aerial imagery from USDA-APFO National Agricultural Inventory Project (NAIP) and may not reflect current ground conditions.

5. Telecommunication utility data was derived and digitized from AT&T.



Germania Site Ascension Parish, LA

BRAC



LEGEND

- Site Boundary (435.63± ac.)
- Parish Boundary
- AT&T Telecommunication Line
- Stream

Existing Roadway

- Rural State Highway



🕇 Baton Rouge Area C	hamber₀
----------------------	---------

Date:	5/25/2023
Project Number:	212161
Drawn By:	BMS
Checked By:	EEB

