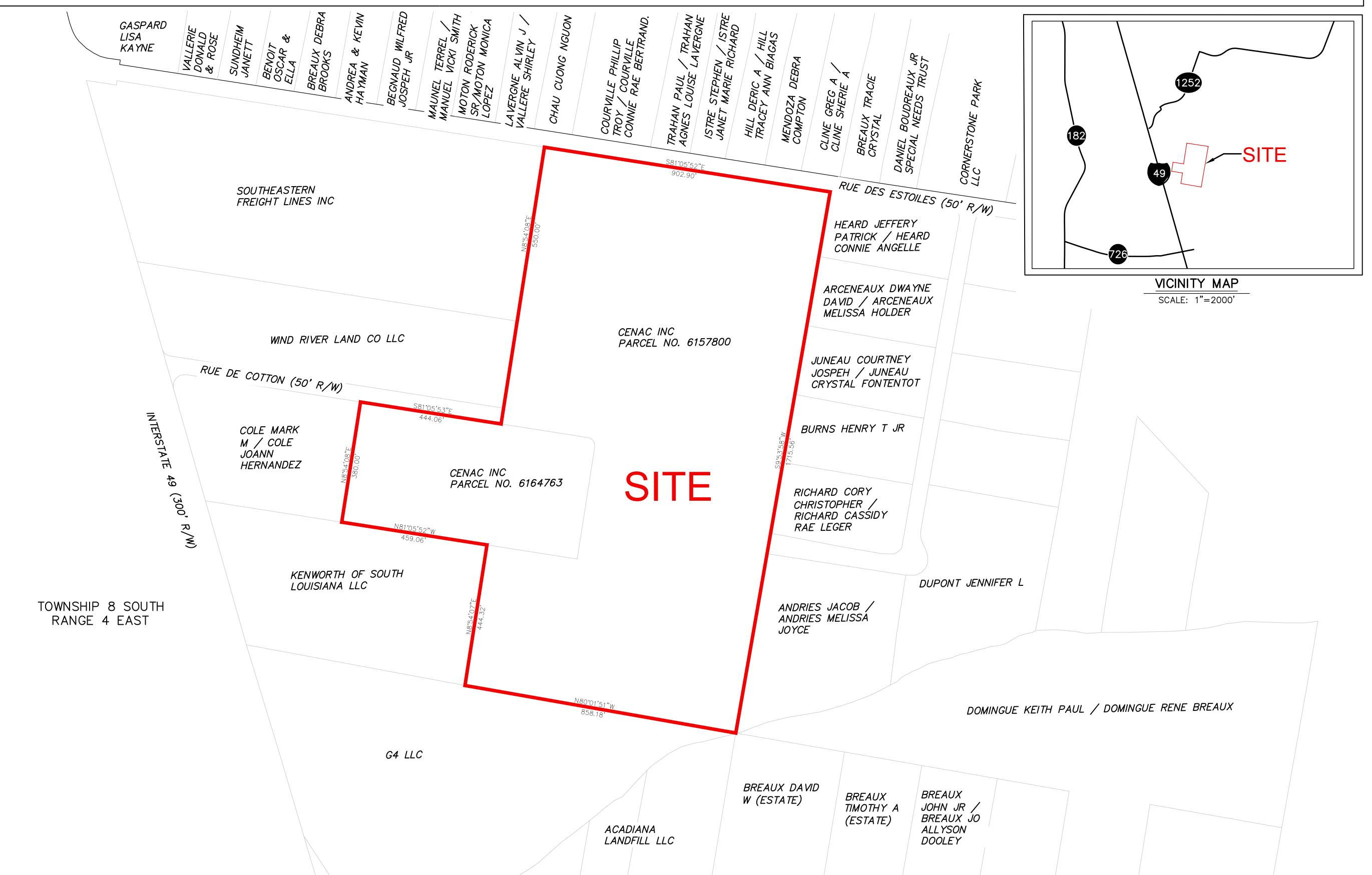


Exhibit D. Cenac Park Property Boundary Exhibit



Cenac Park Property Boundary Exhibit




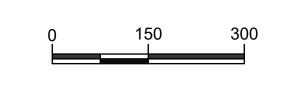
6767 Perkins Road, Suite 200
Baton Rouge, Louisiana 70808
Telephone: 225 769-0546
www.csrsinc.com

Droico

Cenac Park Lafayette Parish, LA







Revisions:		
Description	Date	#
Key Plan:	GEND	LE
SITE BOUNDARY (38.45 AC. ±)		

Property Boundary Exhibit

May 2020
214002
KPH
EEB

GENERAL NOTES:

1. No attempt has been made by CSRS, Inc. to verify title, actual legal ownership, deed restrictions, servitudes, easements, or other burdens on the property, other than that furnished by the client or his representative.
2. Depicted exhibit based on Livingston Parish Clerk of Court Recordings researched from January 1, 1937 to October 6, 2019.

2. Depicted exhibit based on Livingston Parish Clerk of Court Recordings researched from January 1, 1937 to October 6, 2019.
3. This is not a property boundary survey and is not intended to meet the Louisiana standards of practice for property boundary surveys. Bearings and distances of tracts were obtained from document referenced above.
4. The coordinate system used is NAD83 Louisiana State Plane South (US feet). Coordinates were derived by overlaying the boundary on an aerial photograph and are within 100' of true location.