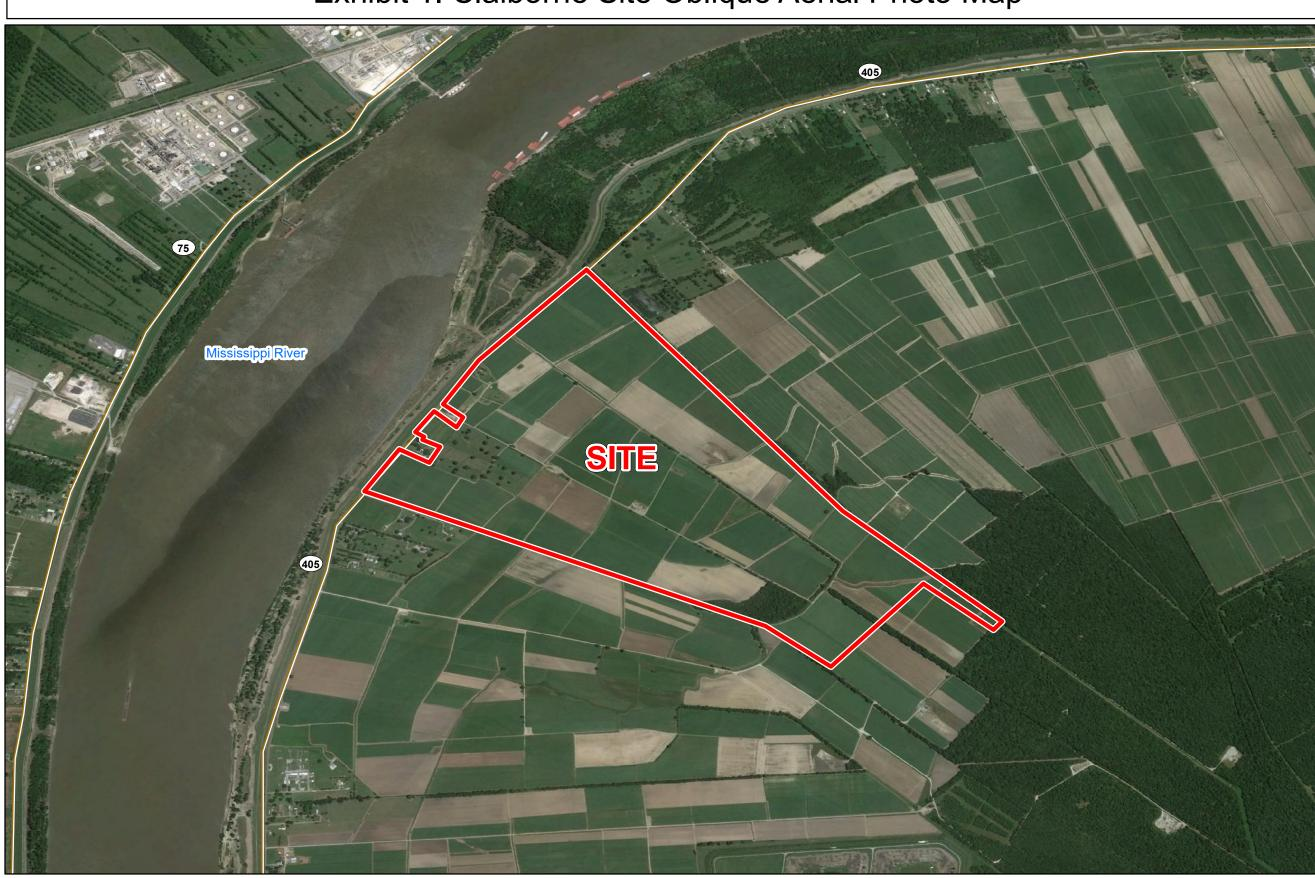
Exhibit Y. Claiborne Site Oblique Aerial Photo Map

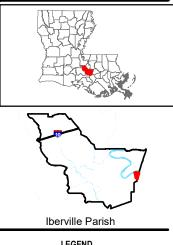


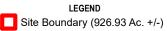
- General Notes: 1. No attempt has been made by CSRS, Inc. to verify site boundary, title, actual legal ownership, deed restrictions, servitudes, easements, or other burdens on the property, other than that furnished by the client or his representative. 2. Transportation data from 2013 TIGER datasets via U.S. Census Bureau at ftp://ftp2.census.gov/geo/tiger/TIGER2013. 3. 2015 aerial imagery from Google Earth and may not reflect current ground conditions.



Oblique Aerial Photo Claiborne Site Iberville Parish, LA

BRAC







Date:	10/10/2016
Project Number:	212161
Drawn By:	AMB
Checked By:	JAY

