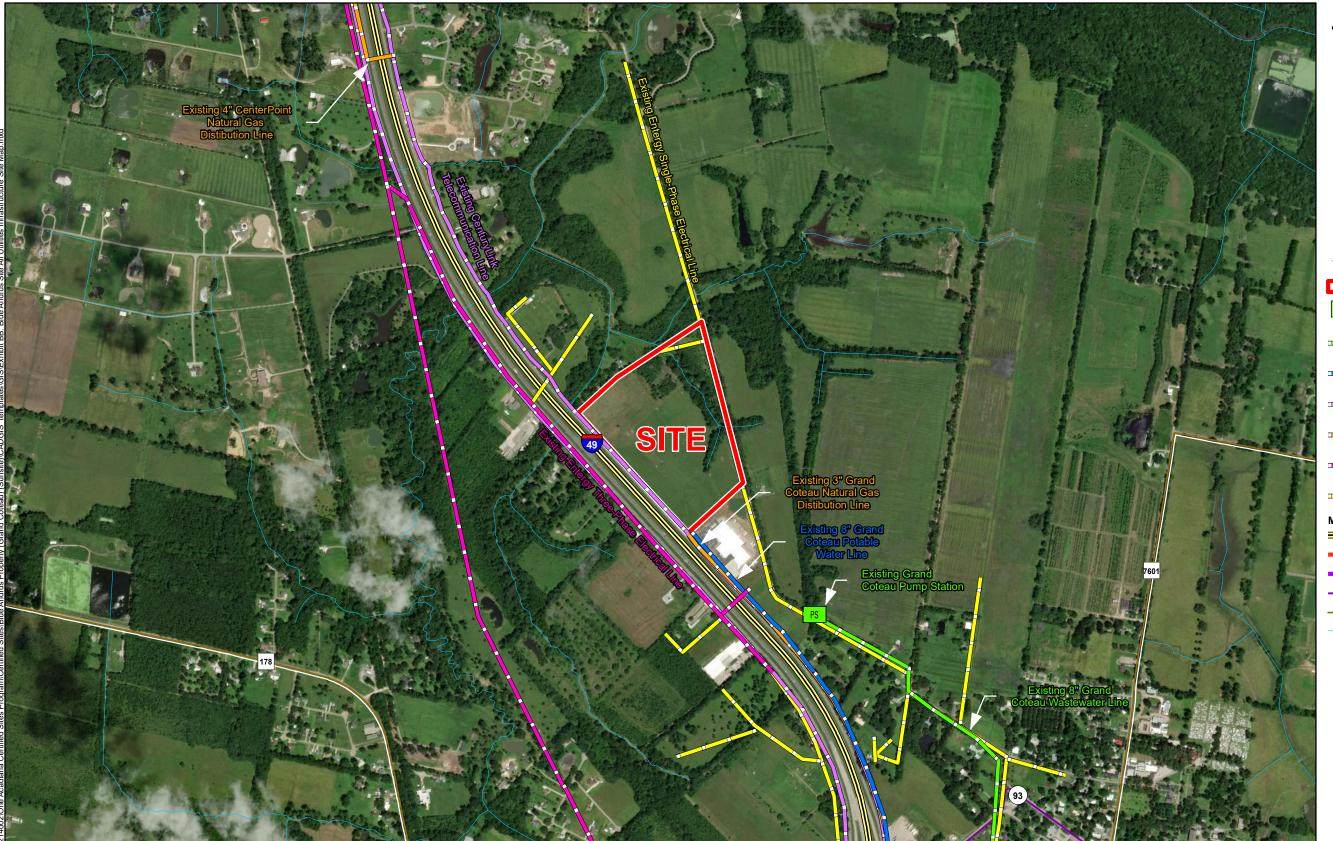
Exhibit BB. Blue Andrus Property All Utilities Infrastructure Site Map





Blue Andrus Property All Utilities Infrastructure Site Map




General Notes:

- 1. No attempt has been made by CSRS, Inc. to verify site boundary, title, actual legal ownership, deed restrictions, servitudes, easements, or other burdens on the property, other than that furnished by the client or his representative.

 2. Transportation data from 2013 TIGER datasets via U.S. Census Bureau at ftp://ftp2.census.gov/geo/tiger/TIGER2013.

 3. Utility information from visual inspection and/or the individual utility operators. Exact field location has not been determined by survey. The lines shown are an approximate representation only and may have been offset for depiction purposes.

 4. 2015 aerial imagery from USDA-APFO National Agricultural Inventory Project (NAIP) and may not reflect current ground conditions.



Blue Andrus Property St. Landry Parish, LA

One Acadiana

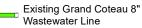




St. Landry Parish LEGEND

Site Boundary **Existing Grand Coteau Pump Station**







Existing CenturyLink Telecommunication Line

Existing Entergy Three-Phase

Existing Natural Gas Distribution

Existing Entergy Singe-Phase Electrical Line

Major Roads

Interstate

US Highway

4-Lane State Highway

Urban State Highway

- Rural State Highway

Stream



Date:	8/21/2018
Project Number:	214002
Drawn By:	DWC
Checked By:	EEB

