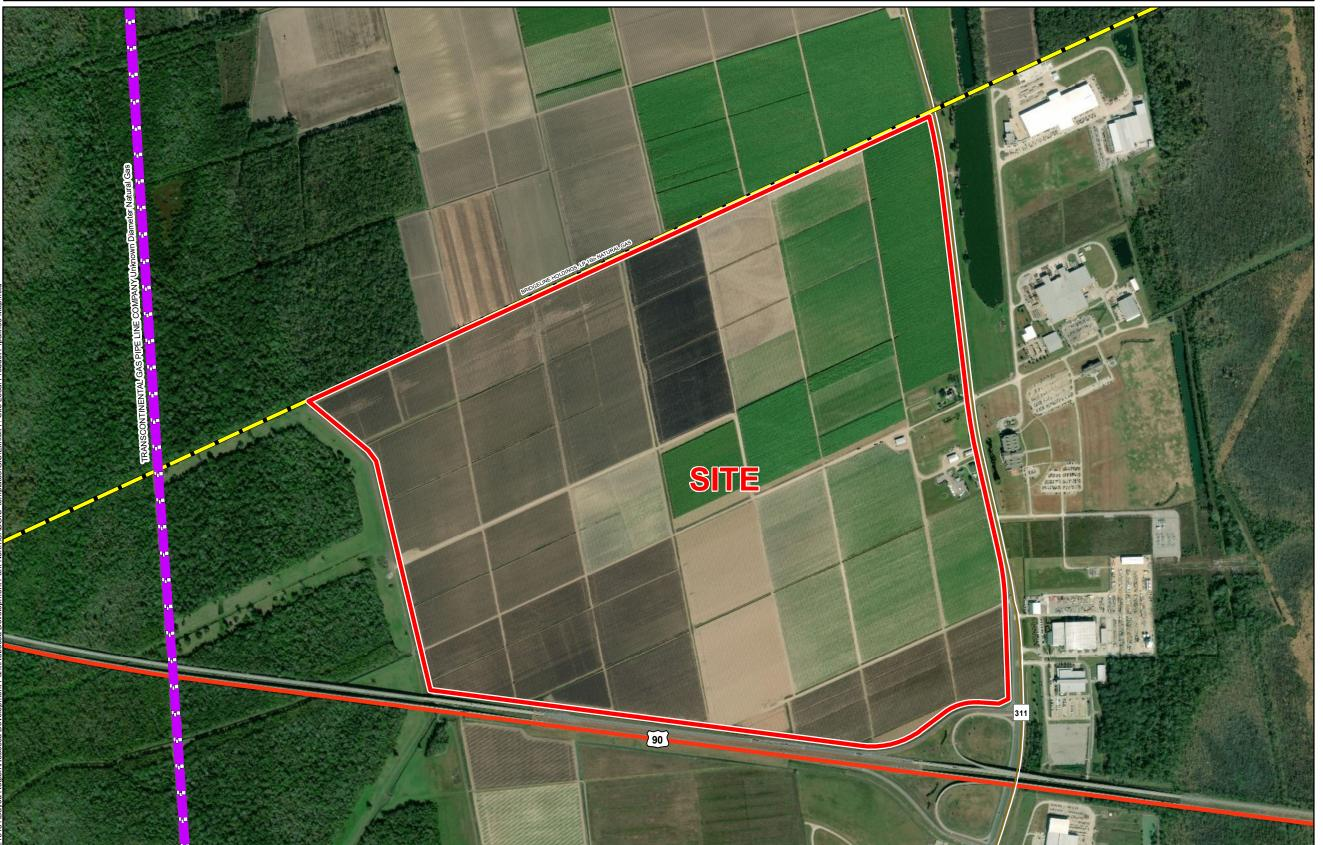




## Exhibit Q. Rebecca Development Park North Local Product Pipelines Map



## Rebecca Development Park North Local Product Pipelines Map




General Notes:

- 1. No attempt has been made by CSRS, Inc. to verify site boundary, title, actual legal ownership, deed restrictions, servitudes, easements, or other burdens on the property, other than that furnished by the client or his representative.

  2. Transportation data from 2013 TIGER datasets via U.S. Census Bureau at ftp://ftp2.census.gov/geo/tiger/TIGER2013.

  3. Pipeline information from IHS, Inc. and is current as of 09/2015. Product types in individual lines can vary and products represented here are current as of the publication of this exhibit, but may change depending on the demands and requirements of each system. Exact field location has not been determined by survey. The lines shown are an approximate representation only and may have been offset for depiction purposes.

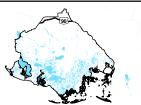
4. 2015 aerial imagery from USDA-APFO National Agricultural Inventory Project (NAIP) and may not reflect current ground conditions.



**Rebecca Development** Park North Terrebonne Parish, LA

SLEC





LEGEND

Site Boundary

Other

National Pipeline Mapping System Pipelines

■ NATURAL GAS

## **Existing Roadway**

- US Highway
- Rural State Highway

Date:	6/25/2019
Project Number:	213151
Drawn By:	DWC
Checked By:	EEB

