# Exhibit G. Calhoun Technology Park - South Site Property Boundary Aerial Exhibit






## Calhoun Technology Park - South Site Property Boundary Aerial Exhibit

### Calhoun Technology Park South Site **Ouachita Parish**



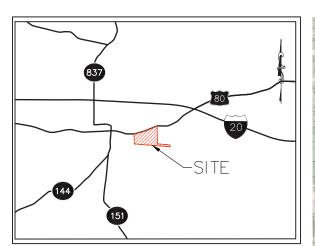




## **Property Bounday**

Date:	January 23, 2018
Project Number:	216269.005
Drawn By:	Drake Cowart
Checked By:	XXX

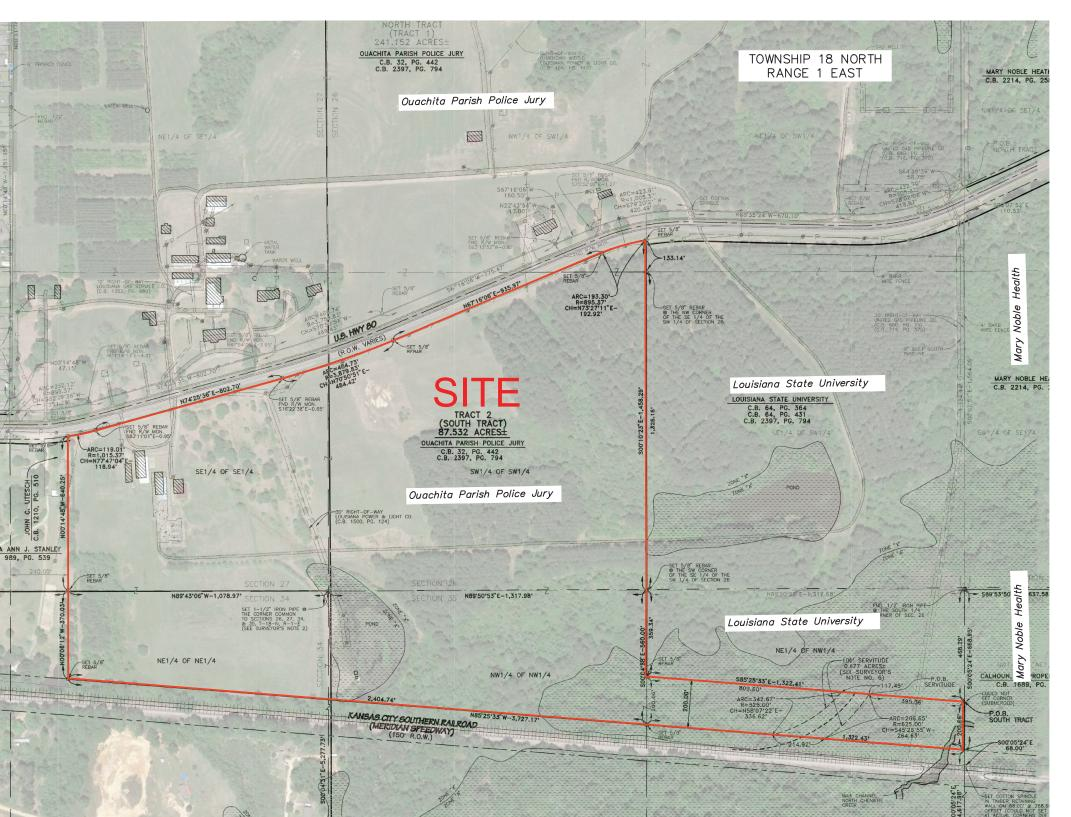
**Aerial Exhibit** 



### VICINITY MAP SCALE: 1"=2000"

## SURVEYOR'S NOTES:

### FLOOD ZONE DATA:



- . No attempt has been made by CSRS, Inc. to verify title, actual legal ownership, deed restrictions, servitudes, easements, or other burdens on the property, other than that furnished by the client or his representative.
- 2. Depicted exhibit based on map entitled "Land District North of Red River" January 24, 2017 which was provided by Lazenby & Associates, Inc.

  3. This is not a property boundary survey and is not intended to meet the Louisiana standards of practice for property boundary surveys. Bearings and distances of tracts were obtained from document referenced above. 4. The coordinate system used is NAD83 Louisiana State Plane North (US feet). Coordinates were derived by overlaying the boundary on an aerial photograph and are within 100' of true location.
- 5. Rights of Way, Easements, and Servitudes shown hereon have not been verified in the field and any shown are for general locative information only.